

### Bridge Package 21

Early Coordination Meeting

May 22, 2025



## Purpose

- Provide Information
- Gauge Industry Interest & Competition
- Get Feedback & Answer Questions



# Disclaimer

• All information provided today is for information only, non-binding, does not constitute legal or other advice, and does not amend or form part of the Final Request for Proposals (RFP).



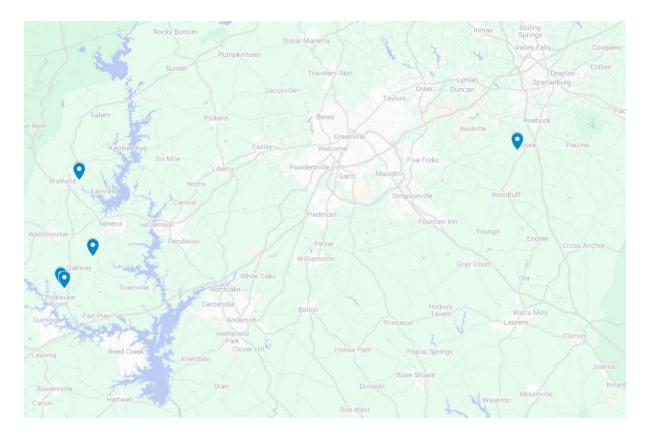
# Agenda

- Location / Overview
- Scope of Work
- Procurement Type
- Schedule
- •Q&A



# **Project Location**

- S-197 over South Tyger River
- <u>S-51 over Snow Creek</u>
- S-133 over Little Cane Creek
- <u>S-168 over Tributary to Choestoea Creek</u>
- <u>S-168 over Little Choestoea Creek</u>





#### S-37-168 over Little Choestoea Creek (Oconee) S-37-168 over Tributary to Choestoea Creek (Oconee)





## S-37-51 over Snow Creek (Oconee)








#### S-37-133 over Little Cane Creek (Oconee)







#### S-42-197 over South Tyger River (Spartanburg)





## **Anticipated Scope of Work**

- Demo existing bridges
- Build new bridge structures
- Construct roadway approaches for new structures.



# Roadway

- Bridges are located on two rural major collectors & two rural local (Group 4) roadways.
- Design speeds range from 35 mph to 50 mph.
- The proposed facilities are comprised of two lane roadways with 10 to 11-foot travel lanes and paved shoulders.
- Low volume bridge design criteria is applicable for the two bridge sites on S-168.
- Low potential for DE's or Criteria Variance



## Structures

- Adjacent Box Beam / Cored Slab (with asphalt overlay) structure type anticipated for all 5 bridges.
- 100' box beam minimum channel span will be specified at all sites. 1 single span and 4 multi-span bridges with coredslab approach span(s). Minimum bridge length will be specified.
- Roadway geometry and setbacks (instead of hydraulics) are controlling layout at all sites except South Tyger River.





# Environmental

- PCEs will be provided
- Teams responsible for permitting and any required mitigation
- NWP 3 allowable option

- S-37-133 over Little Cane Creek
  - General Permit anticipated
    - Available Mitigation Bank: Big Generostee Mitigation Bank
  - Tree clearing restrictions (Apr 1 Sept 30)
  - Bridge demo restrictions (Nov 16 – Mar 31)



# **Anticipated Project Information**

- Survey
- Hazardous Materials
- Hydrology
- Conceptual Road plan & profiles
- Structures
  - SI&A sheets
  - Conceptual Bridge Plans
- Utilities
  - provided to short-listed teams
- Environmental
- Geotech





# **Anticipated Procurement Type**

- Two Phase
- Best Value
- Weighted Criteria Formula
- Formal ATCs
- DBE Goal
- Stipends



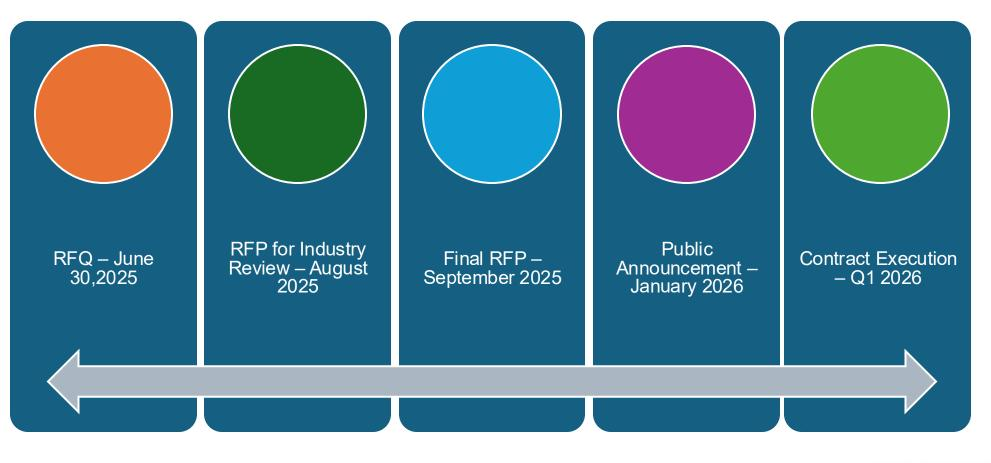


#### **Procurement Changes from Previous Packages**

### Key Individuals

Project Management Team

### **Anticipated Project Schedule**





## **Questions/Discussion**



Michael Pitts, PE, Assoc. DBIA Office of Alternative Delivery

P 803-737-2566 E pittsme@scdot.org

South Carolina Department of Transportation 955 Park Street, P.O. Box 191, Columbia, SC 29202-0191

