

South Carolina Department of Transportation
On Behalf of the Federal Highway Administration - South Carolina Division Office



#### PROCESSING FORM FOR PROGRAMMATIC CATEGORICAL EXCLUSIONS NON MAJOR FEDERAL ACTIONS

Project ID	40308	Route	US 301	County	Orangeburg				
	Part 1 - Project Description								
Include the	Project Name/Des	cription							
Purpose of the project is to replace the two existing bridges, north and southbound, on US 301 in Orangeburg county over Four Hole Swamp creek. The southbound bridge is 26' wide and 246' long and was constructed in 1950. The northbound bridge is 39' wide and 290' long and was constructed in 1970. The southbound bridge is currently restricted to 1 lane due to structural issues. Due to the structural deficiencies, the bridges need to be replaced to maintain operational purposes. The new bridges will be constructed onalignment utilizing a temporary bridge for maintenance of traffic during construction.									
			Part 2 - PCE Type						
			on from 23 CFR Part 771.117 that b Agreement for a more detailed						
23 CFR 771.	17(c) Bridge rehabi	litation, reco	nstruction, or replacement or railroad	crossing im	orovements				
23 CFR 771.	17(d)								
Part 3 - Thresholds									
To be processed as a Programmatic Categorical Exclusion (PCE) the following conditions must be met in addition to the General Criteria (as outlined in the PCE Agreement between FHWA-SC and SCDOT). Place a "X" in the appropriate box below. If the answer is "Yes" to any of the below criteria, SCDOT will consult with FHWA-SC to determine the appropriate level of NEPA documentation required and forward to FHWA-SC for approval. *Reference Part 4 of the Processing form or Section IV of the PCE Agreement for more details and definitions regarding each threshold.									
1. Invo	olves any unusual circ	cumstances a	s described in * <u>23 CFR Part 771.117(b</u> )	1	☐ Yes	⊠ No			
	acquisition of more t ght-of-way	than * <u>minor a</u>	amounts of temporary or permanent s	strips	☐ Yes	⊠ No			

	Part 3 - Thresholds Continued						
3.	Involves acquisitions that result in residential or non-residential displacements	☐ Yes	⊠ No				
4.	Results in capacity expansion of a roadway by adding through lanes	☐ Yes	⊠ No				
5.	Involves construction that would result in *major traffic disruptions	☐ Yes	⊠No				
6.	Involves *changes in access control requiring FHWA approval	☐ Yes	⊠ No				
7.	An adverse effect determination under Section 106 of the National Historic Preservation Act.	☐ Yes	⊠ No				
8.	Use of Section 4(f) property that cannot be documented with a FHWA <i>de minimis</i> determination or a programmatic Section 4(f) other than the programmatic evaluation for the use of historic bridges	☐ Yes	⊠ No				
9.	Any use of a Section 6(f) property	☐ Yes	⊠ No				
10.	Requires an Individual USACE 404 Permit	Yes	⊠ No				
11.	Requires an Individual U.S. Coast Guard Permit.	Yes	⊠ No				
12.	Work encroaching in a regulatory floodway, adversely affecting the base floodplain (100 yr.) pursuant to E.O. 11988 and 23 CFR Part 650 Subpart A	☐ Yes	⊠ No				
13.	Construction in, across, or adjacent to a river designated as a National Wild and Scenic River	☐ Yes	⊠ No				
14.	Involves an increase of 15 dBA or greater on any noise receptor or abatement measures are found to be feasible and reasonable due to noise impacts	Yes	⊠ No				
15.	May affect and is likely to adversely affect a Federally listed species or designated critical habitat or projects with impacts subject to the BGEPA	☐ Yes	⊠ No				
16.	Involves acquisition of land for hardship, protective purposes, or early acquisition	Yes	⊠ No				
17.	Does not meet the latest Conformity Determination for air quality non-attainment areas (if applicable).	☐ Yes	⊠ No				
18.	Any known or potential <u>major</u> hazardous waste sites within the right-of-way.	☐ Yes	⊠ No				
19.	Is not included in or is inconsistent with the STIP and/or TIP	☐ Yes	⊠ No				

Part 3 Continued - Additional criteria to be completed for disposal of excess righ	t-of-way F	CE
I. Is the parcel part of a SCDOT environmental mitigation effort or could it be used for environmental mitigation?	☐ Yes	☐ No
2. Is there a formal plan to use this parcel for a future transportation project (is it part of an approved LRTP)?	☐ Yes	☐ No
Part 4 - Threshold Definitions		
Unusual Circumstances (23 CFR Part 771.117) - Unusual circumstances are defined as:		
a. Significant environmental impacts; b. Substantial controversy on environmental grounds; c. Significant impact on properties protected by Section 4(f) of the DOT ACT or Section 106 of the National Histor d. Inconsistencies with any Federal, State, or local law, requirement, or administrative determination relating to t of the action.		
Minor Amount of Right-of-Way (ROW):		
A minor amount of ROW is defined as less than 3 acres per linear mile for linear projects or less than 10 acres of in projects (eg: intersections, bridges), and no removal of major property improvements. Examples of major improvesidential and business structures, or the removal of other features which would change the functional utility of of minor improvements, such as fencing, landscaping, sprinkler systems, and mailboxes would be allowed.	vements inclu	ıde
Major Traffic Disruptions:		
A major traffic disruption is defined as an action that would result in: a) adverse effects to through-traffic busines substantial change in environmental impacts, or c) public controversy associated with the use of the temporary closure.  Changes in Access Control:		
Requires approval from FHWA for changes in access control on the Interstate system (eg: Interchange Modification	on Reports or	Interchange
Justification Reports). Additional Comments if Needed:		
Additional Comments if Needed:		1
Relevant field studies and environmental reviews have been completed to determine that the project forth in the Programmatic Categorical Exclusion Agreement signed by FHWA-SC and SCDOT. It is undeadditions/deletions to the project may void environmentally processing the project as presently classic engineering changes must be bought to the attention of SCDOT Environmental Services Office immediately in the project file and one (1) copy has been provided to FHWA.	erstood that fied; conseq	any uently, any
Approved By: Will McGoldrick Date: 2022.03.18 09:03:32 -04'00' Date  Material Digitally signed by Will McGoldrick Date Date  Date Date Date Date Date Date Date Date	r 18, 2022	
Primavera: X Yes No NEPA Start Date: Dec 1, 2021 Does the project contain commitments?: (if Yes attach to form	n) 🗵 Yes	☐ No

Form Updated: 3-30-2021 Page 3 of 3

Date: 01/18/2022





☐ Special Provision

	TVEF7CETVITIOTY	VIETTI NE CONTINUI I I VIET	1131 0101				
Project ID: 40308 County	: Orangeburg	District : District 7	Doc Type:	PCE	Total # of Commitments:	9	
Project Name: US 301 Bridges over Fou	r Hole Swamp Creek I	Replacement					
The Environmental Commitment Contractor Responsible measures listed below are to be included in the contract and must be implemented. It is the responsibility of the Program Manager to make sure the Environmental Commitment SCDOT Responsible measures are adhered to. If there are questions regarding the commitments listed please contact:							
CONTACT NAME: Brad Reynolds			PHONE #:	803-737-1440	)		
ENVIRONMENTAL COMMITMENTS FOR THE PROJECT							
Water Quality	NEPA Doc I	Ref:	Res	sponsibility:	CONTRACTOR		
The contractor will be required to n policies contained in 23 CFR 650B a edition) and Supplemental Technica fences, sediment basins, etc. as app	nd the Department' Il Specifications on S	s Supplemental Spec Seeding (latest edition	cification on on on). Other m	Erosion Cont easures inclu	rol Measures ( uding seeding,	latest silt	
					☐ Spec	cial Provision	
Migratory Bird Treaty Act	NEPA Doc F	Ref:	Res	sponsibility:	CONTRACTOR		
The federal Migratory Bird Treaty Act, 16 USC § 7 sell, barter, purchase, deliver or cause to be ship not. The South Carolina Department of Transpormigratory birds and the destruction of their activ	ped, exported, imported, t tation (SCDOT) will compl e nests.	ransported, carried or recei with the Migratory Bird T	ved any migrator reaty Act of 1918	y bird, part, nest, in regard to the	egg or product, ma avoidance of taking	nufactured or g of individual	
The contractor shall notify the Resident Construction The RCE will coordinate with SCDOT Environment coordination, it will be determined when construction will be determined when construction will cear determine the next course of action.	ntal Services Office (ESO), uction/demolition/mainter	Compliance Division, to de nance can begin. If a nest i	termine if there a s observed that v	are any active bir was not discovere	ds using the structured after construction	ure. After this n/demolition/	
The use of any deterrents by the contractor des The cost for any contractor provided deterrents v			d by the RCE wit	h coordination fro		ance Division.	
Γ.							
Stormwater	NEPA Doc I	Ref:	Re	sponsibility:	CONTRACTOR		
Stormwater control measures, both during construction and post-construction, are required for SCDOT projects with land disturbance and/or constructed in the vicinity of 303(d), TMDL, ORW, tidal, and other sensitive waters in accordance with the SCDOT's MS4 Permit. The selected contractor would be required to minimize potential stormwater impacts through implementation of construction best management practices, reflecting policies contained in 23 CFR 650 B and SCDOT's Supplemental Specifications on Seed and Erosion Control Measures (latest edition).							

Project ID :	40308

#### SCDOT NEPA ENVIRONMENTAL COMMITMENTS FORM



ENVIRO	ENVIRONMENTAL COMMITMENTS FOR THE PROJECT							
General Permit	NEPA Doc Ref:		Responsibility:	CONTRACTOR				
Impacts to jurisdictional waters will be permitted under a Department of the Army Section 404 permit from the U.S. Army Corps of Engineers. Based on preliminary design, it is anticipated that the proposed project would be permitted under SCDOT's General Permit (GP). The required mitigation for this project will be determined through consultation with the USACE and other resource agencies.								
				Special Provision				
				<del></del>				
Cultural Resources	NEPA Doc Ref:		Responsibility:	CONTRACTOR				
The contractor and subcontractors mus remains, including but not limited to concentrations during the construction Construction Engineer (RCE) will be imm work shall cease until the SCDOT Archaeo	arrowheads, po phase of the pediately notified	ottery, ceramics,flakes, project, if any such re and all work in the vicin	bones, graves, mains are enco	gravestones, or brick buntered, the Resident				
				Special Provision				
				·				
Non-Standard Commitment	NEPA Doc Ref:		Responsibility:	CONTRACTOR				
Floodplains								
The project will be designed in an effort floodplain impacts will be coordinated agencies as necessary. The Engineer of management compliance to the local of	d with the local of Record will se	county NFIP representand a set of final plans a	tive and approp	oriate regulatory				
				Special Provision				

Project ID :	40308

#### SCDOT NEPA ENVIRONMENTAL COMMITMENTS FORM

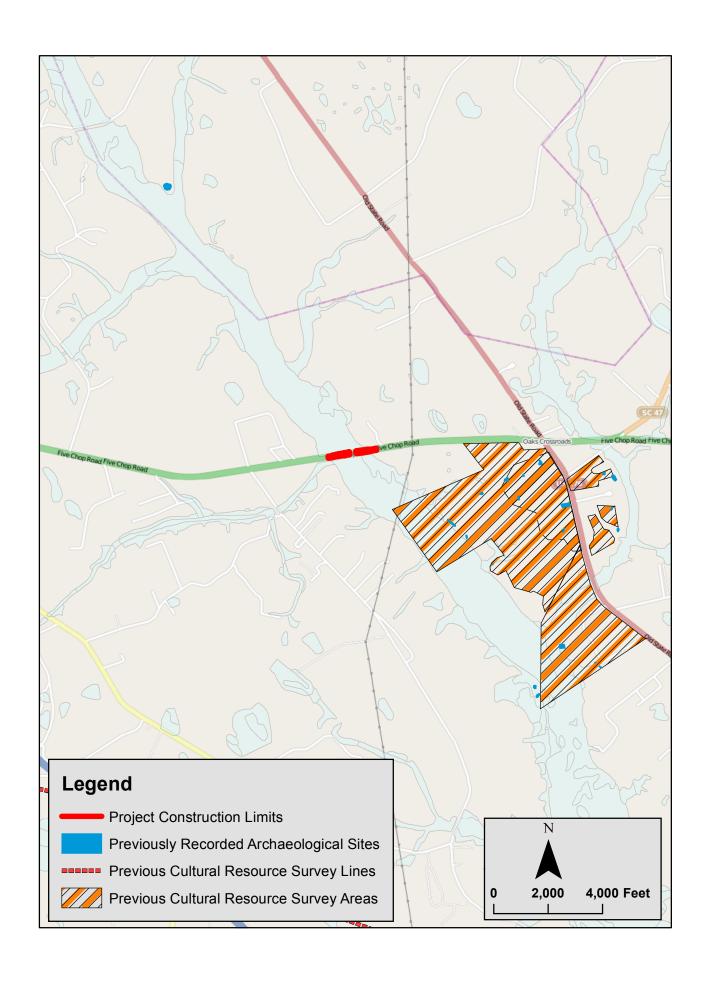


ENVIRONMENTAL COMMITMENTS FOR THE PROJECT							
Lead-Based Paint	NEPA Doc Ref:		Responsibility:	CONTRACTOR			
The existing structures shall be removed a Standard Specifications. The Contractor's structural components containing lead-base paints shall comply with all applicable Fed in soil, and worker health and safety.	s attention is called sed paints. Remov	d to the fact that this proje al and disposal of struct	ect may require re ural components	emoval and disposal of containing lead-based			
				Special Provision			
	NEPA Doc Ref:		Responsibility:				
				Special Provision			
	NEPA Doc Ref:		Responsibility:				
				Special Provision			

-	
	-
Bulgar Green Arts	economical Management

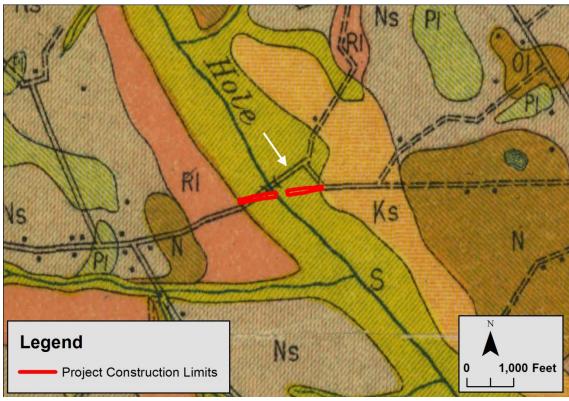
# Cultural Resources Project Screening Form

					1		O	
File Number:	38.040308	PIN:	40308	Route:	US 301		County:	Orangeburg
Project Name							,	
US 301 Bridge		over F	our Holes	Swamp				
Type 1: Resurfa	sing installatio	n of for	sing signs	navamani	· markings	Dur	:	
traffic signals, p bicycle/ped lane	assenger shelte	rs, railro	oad warning	g devices,			oject Type	
Type 2: Off-syst involve turn land length)								
Type 3: Projects widening)	that do not fal	l into Ty	pe 1 and Ty	pe 2 cate	gories (e.g. ro	oad		
Comments								
>1913, but an the project are or no site pote findings of the was found to l	old roadbed ee ea was shown ential. A pedes e documentary be dry, but thi Il not be impa	entered to be lo strian re vinvesti s area is cted by	the NE poor lying are connaissa igation. Or s mapped the project	rtion of t nd at leas nce of th nly the ea as outsid ct as curr	he project a t intermitte e project an stern-most e the projec ently design	rea. Addit ntly inund ea conduc approxima t constructed. No his	ionally, all bated, and thated on 6-24 ately 55 metation limits.	in the project area but a small portion of herefore to have little -14 confirmed the ters of the project area The old roadbed was rties affected. No
Effect Determin	nation:	N	o Historic	Propertie	s Affected			
*SHPO consulta Determination		ed for a	II Type 3 p	orojects a	nd any proje	ect with a	No Adverse	or Adverse Effect
a Programmation Or Preservation Or nave no effect	c Agreement b ffice, and the b on historic pro provides evide	etweer South Coperties	n the Fede arolina De , the comp	ral Highw partmen pletion of	vay Adminis t of Transpo this screen	tration, th rtation. F ing form v	e South Car for Type I an vith support	d Type II projects under olina State Historic d Type II projects that ing documentation (e.g. he National Historic
Prepared by:	William Jurge	elski		Rev	iew Date:	6/24	1/2014	





Lidar Image of Project Area.



Approximate Location of Project Area on the 1913 USDA Bureau of Soils Soil Map of Orangeburg County. The White Arrow Indicates the Road Segment that Probably Corresponds to the Old Roadbed Noted North of the Project Construction Limits.



Old Road Bed North of Project Construction Limits. View NE.



Typical Vegetation at East End of Project Area, North of Construction Limits. View W.



Typical Vegetation in Central Portion of Project Area, North of Construction Limits. View W.



Inundated Portion of Project Area, North of Construction Limits. View NW.

### Biological Survey for US 301 Bridge Replacement over Four Holes Swamp, Orangeburg County, South Carolina

	1	
Prepared by:	2d sperson	Biologist

Pursuant to Section 7 of the Endangered Species Act a field survey was conducted on the proposed new right of way. The following list of endangered (E), threatened (T), state threatened (ST) species was obtained from the U. S. Fish and Wildlife Service:

#### **ANIMALS**

Bald eagle – *Haliaeetus leucocephalus* – (BGEPA)
Frosted flatwoods salamander – *Ambystoma cingulatum* – (T)
Red-cockaded woodpecker – *Picoides borealis* – (E)
Wood stork – *Mycteria americana* – (E)
Atlantic sturgeon – *Acipenser oxyrinchus* – (E)
Shortnose sturgeon – *Acipenser brevirostrum* – (E)

#### **PLANTS**

Canby's dropwort – Oxypolis canbyi – (E)

#### **METHODS**

The project area was examined by reconnaissance methods and remote sensing data on June 30, 2014. Habitats surveyed were determined by each species ecological requirements.

#### RESULTS

The improvements will require primarily palustrine forested wetland and some areas of upland forested. The wetland areas consists of sweetgum (*Liquidambar styraciflua*), red maple (*Acer rubrum*), tulip poplar (*Liriodendron tulipifera*), bald-cypress (*Taxodium distichum*), and water tupelo (*Nyssa aquatica*). The upland forested areas are characterized by loblolly pine (*Pinus taeda*) and saw palmetto (*Serenoa repens*).

Based on the lack of suitable habitat and no observations of the federally listed species during the assessment, the proposed action will not affect any threatened or endangered species or critical habitats currently listed by the USFWS for Orangeburg County.

 From:
 Frierson, Ed W

 To:
 McGoldrick, Will

 Subject:
 RE: 301 over 4 Hole

**Date:** Tuesday, October 26, 2021 2:53:33 PM

Attachments: image001.png image002.png

#### Will,

The endangered species list has not changed since 2014 so according to USFWS standards, the BA is still valid. Let me know if anyone questions that or if you have any additional questions. Ed

From: McGoldrick, Will < McGoldriWR@scdot.org>

**Sent:** Tuesday, October 26, 2021 11:03 AM **To:** Frierson, Ed W < Frierson EW @scdot.org>

**Subject:** 301 over 4 Hole

#### Ed,

Can you take a look over the BA you did back in 2014 for this CE-B and verify if it needs updating or not, please? The BA is towards the middle part of the CE.

#### Respectfully,



### Will McGoldrick, Assoc. DBIA

Alternative Delivery Environmental Coordinator

P 803-737-1326

E mcgoldriwr@scdot.org

955 Park Street, P.O. Box 191, Columbia, SC
29202-0191





## **Watershed and Water Quality Information**

General Information

**Applicant Name: SCDOT** Permit Type: MS4

Address: 4694 FIVE CHOP RD, SOUTH CAROLINA, 0 Latitude/Longitude: 33.457307 / -80.648269

MS4 Designation: Not in designated area Monitoring Station: E-048

Within Coastal Critical Area: No Water Classification (Provisional): FW-SP

Waterbody Name: FOUR HOLE SWAMP **Entered Waterbody Name:** 

Parameter Description

NH3N	Ammonia	CD	Cadmium	CR	Chromium
CU	Copper	HG	Mercury	NI	Nickel
PB	Lead	ZN	Zinc	DO	Dissolved Oxygen
PH	pН	TURBIDITY	Turbidity	ECOLI	Escherichia coli (Freshwaters)
FC	Fecal Coliform (Shellfish)	BIO	Macroinvertebrates (Bio)	TP	(Lakes) Phosphorus
TN	(Lakes) Nitrogen	CHLA	(Lakes) Chlorophyll a	ENTERO	Enterococcus (Coastal Waters)
HGF	Mercury (Fish Tissue)	PCB	PCB (Fish)		

Impaired Status (downstream sites)

Station	NH3N	CD	CR	CU	HG	NI	РВ	ZN	DO	PH	TURBIDITY	ECOLI	FC	BIO	TP	TN	CHLA	ENTERO	HGF	PCB
E-048	Х	Х	Х	Х	N	Х	Х	Х	Х	Х	Х	Х	Х	Х	Х	Х	Х	Х	Х	Х
E-111	F	F	F	F	Α	F	F	F	F	F	F	InTN	Х	Х	Х	Х	Х	Х	Х	Х
E-112	Α	Α	Α	Α	Α	Α	Α	Α	Α	Α	Α	Α	Х	Х	Х	Х	Х	Х	Х	Х
E-100	Α	Α	Α	Α	Α	Α	Α	Α	Α	Α	Α	Α	Χ	Х	Х	Χ	Х	Х	Х	Х

F = Standards full supported N = Standards not supported A = Assessed at upstream station

X = Parameter not assessed at station

WnTN = Within TMDL, parameter not supported InTN = In TMDL, parameter not supported

WnTF = Within TMDL, parameter full supported InTF = In TMDL, parameter full supported

Parameters to be addressed (those not supporting standards)

ECOLI - Escherichia coli (Freshwaters) **HG** - Mercury

Fish Consumption Advisory

Waters of Concern (WOC)

TMDL Information - TMDL Parameters to be addressed

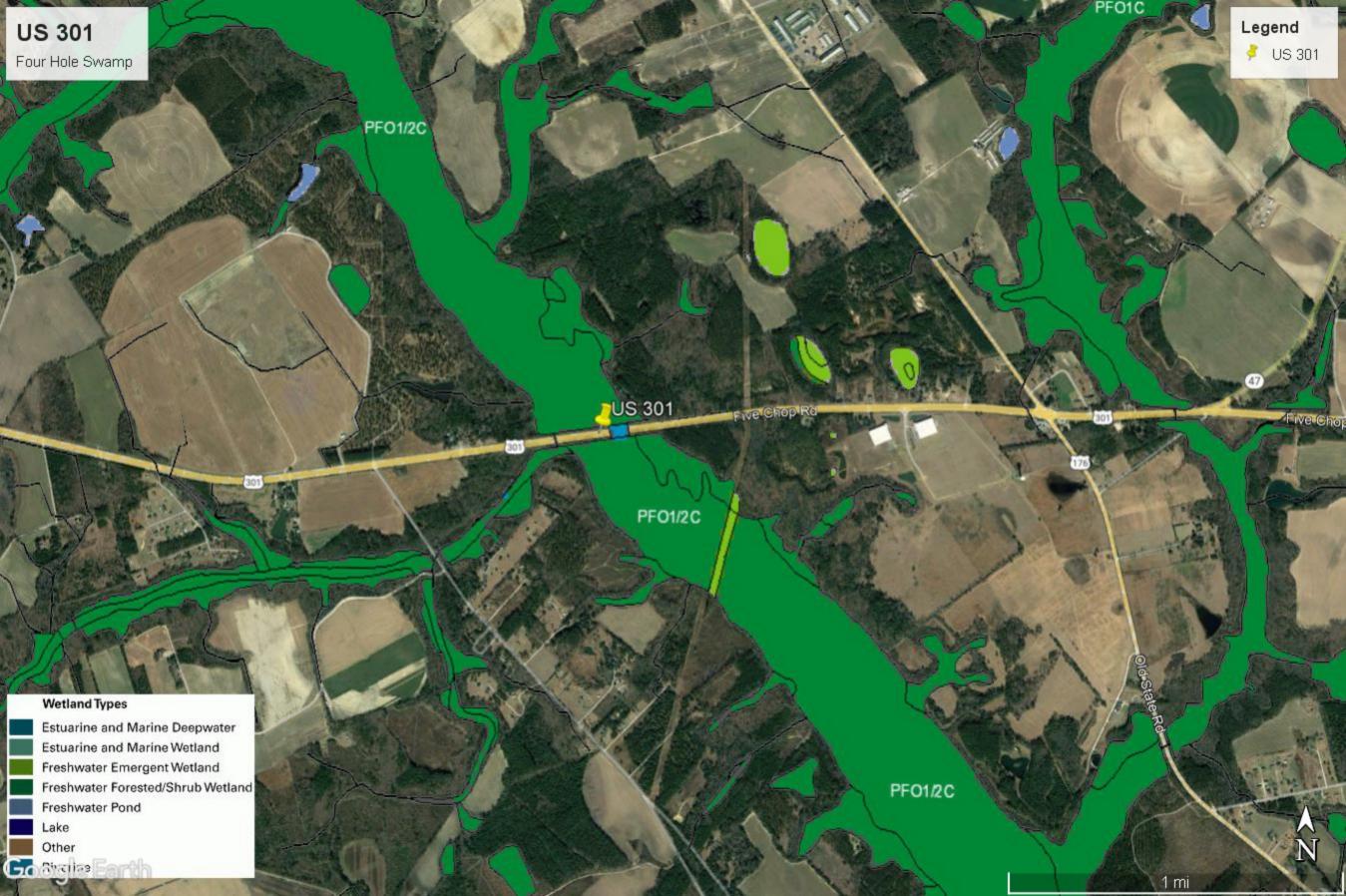
TMDL Site: E-111 In TMDL Watershed: Yes TMDL Parameter: Ecoli TMDL Report No: 010-2020 TMDL Document Link: https://scdhec.gov/sites/default/files/media/document/UFHS\_ECOLI\_TMDL.pdf

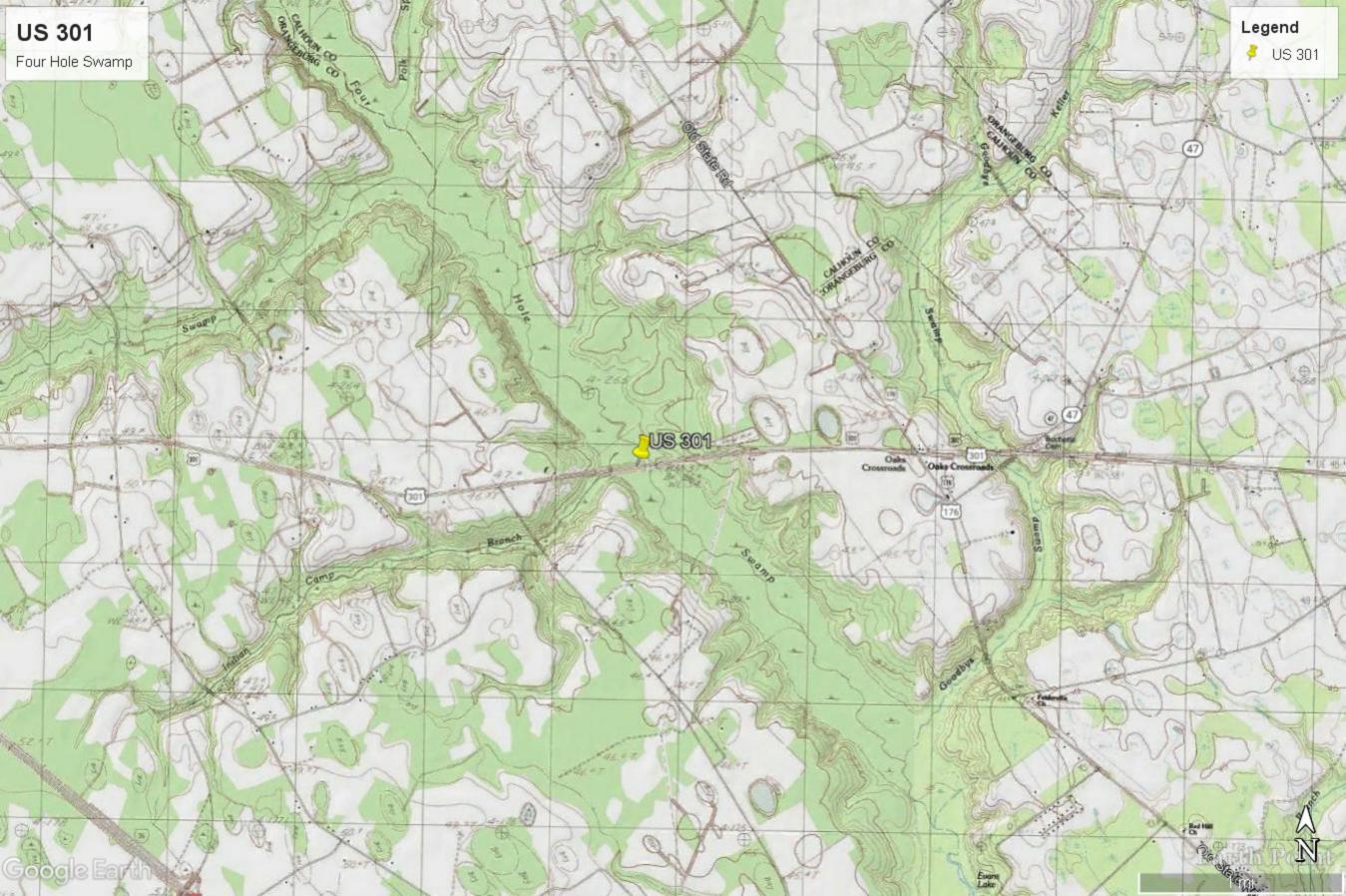
Report Date: January 12, 2022

Date:	1/12/22	2

## PERMIT DETERMINATION

FROM Will McGoldrick	COMPANY SCDOT
CONTACT INFO (phone and/or e	email) 803-737-1326; mcgoldriwr@scdot.org
SCDOT PROJECT ENGINEER	
$_{ m TO}^{-}$ Will McGoldrick - Design B	
Project Description Bridge rep	placement over Four Hole swamp along US 301
Route or Road No. 301	County Orangeburg
CONST. PIN 40308 OTHER	PINS or STRUCTURE #
RESPONSE:	
OIt has been determined that no	permits are required because:
The following permit(s) is/are (Please check which type(s	e necessary: s) of permit the project will need)
USACE Permit	GP IP 401 JD
OCRM Permit	CAP CZC
	SCDHEC NAVGP — if checked a USCG and/or USACE navigable permit also be required, but will be determined during the NEPA and Permitting stages.
Other	
Water Classification: <select one<="" td=""><td>e&gt; Print and attach the SCDHEC water quality report</td></select>	e> Print and attach the SCDHEC water quality report
303(d) listed	no yes, for * HG (fish)
	yes, for * Ecoli  *List all that apply using the SCDHEC abbreviations
Comments:	
	ed on the most recently available information at the time. This is subject to change if the design of the project is modified.  Will McGoldrick Digitally signed by Will McGoldrick Date: 2022.01.12 10.32:13 -0500' 1/12/22
	Biologist, SCDOT/Consultant Date





#### NOTES TO USERS

This map is for use in administering the National Flood Insurance Program. It does not necessarily identify all areas subject to flooding, particularly from local drainage sources of small size. The community map repository should be consulted for possible updated or additional flood hazard information.

To obtain more detailed information in areas where Base Flood Elevations (BHEs) and/or floodways have been determined, users are encouraged to consult the Flood Profiles and Floodway Data and/or Summary of Stillwater Elevations tables contained within the Flood insurance Study (FIS) report that accompanies tables contained within the Flood Incurance Study (FIS) report that accompanies the FIRM. Users should be evere that BFEs shown on the FIRM represent rounded whole-lock elevations. These BFEs are intended for flood inscratus along information accordingly, flood elevations data presented in the FIS sport should be utilized in conjunction with the FIRM for purposes of construction and/or modification and presented in the FIS sport should be utilized in conjunction with the FIRM for purposes of construction and/or tooplant management.

Coastal Base Flood Elevations shown on this map apply only instead of 0.07 North American Perical Datum of 1908 (NAV) 88). Uses of this Filled Solid savine that coastal flood elevations are also provided in the Summary of Silluster levations table in the Flood Insurance Study Report for the jurisdiction. Elevations shown in the Summary of Silluster Elevations table when I've used the shown in the Summary of Silluster Elevations table when I've used for the several section of the Fillich Silluster Elevations table when they are ligher than the devations a form on this Fillich.

Boundaries of the floodways were computed at cross sections and interpolated between cross sections. The floodways were based on hydraulic considerations with regard to requirements of the Notitional Flood Inneurance Program. Floodway widths and other pertinent floodway data are provided in the Flood Insurance Study report for the jurisdiction.

Certain areas not in Special Flood Hazard Areas may be protected by **flood** control structures. Refer to Section 2.4 "Flood Protection Measures" of the Flood Insurance Study report for information on flood control structures in this jurisdiction.

The projection used in the proparation of this map was Sculb Caronias State Piner. PPS-CONE 500. The between I datum was MADS. O CRES process Dimer. Process Cone 500. The between I datum was MADS. O CRES process Dimer. Project Caronia Car

Flood elevations on this map are referenced to the North American Vertical Datum of 1998. These flood elevations must be compared to structure and ground elevations reterenced to the same vertical datum. For information regarding conversion between the National Geodetic Vertical Datum of 1929 and the North convention between the realizing additional ventual battern of 1928 and the North American Vertical Datum of 1938, wait the National Geodetic Survey website at http://www.ngs.noaa.gov.or.contact.the National Geodetic Survey at the following address:

NG8 Information Services NOAA, NNGS12 National Georetic Survey, SSMC-3, #9202 1315 Fast-West Highway Silver Spring, Maryland 20010-3282 (301) 715-3242

Base map information shown on the Flood Insurance Rate Map (FIRM) was derived from the U.S. Geological Survey (UGDS), Nethonal Geologic Survey, and Committee Geological Survey, Geologi

This map may reflect more detailed or up to date afterim channel configurations than those shown on the previous TITM. The floodplains and floodplains that we have the configuration of the configura As a result, the profile baselines may deviate significantly from the new base may channel representation and may appear outside of the floodplain.

Corporate limits shown on this map are based on the best data available at the time of publication. Because changes due to annexations or de-annexations may have occurred after this map was published, map users should contact appropriate community difficults to verify current corporate limit locations.

Please refer to the separately printed Map Index for an overview map of the country showing the layout of map penels: community map repository addresses; and a Listing of Communities table containing National Flood insurance Program dates for each community as well as a listing of the penels on which each community is located.

For information on available products associated with this FIRM visit the Map Service Center (MSC) website at http://msc.fema.gov. Available products may include previously issued Letters of Map Changra, a Floud insurance Study Report, and/or digital versions of this map, Many of these products can be ordered or obtained discult from the MSC website.

If you have questions about this map, how to order products or the National Flood Insurance Program in general, please cell the FEMA Map Information eXchange at 1-977-FEMA-MAP (1-977-336-2627) or visit the FEMA website at

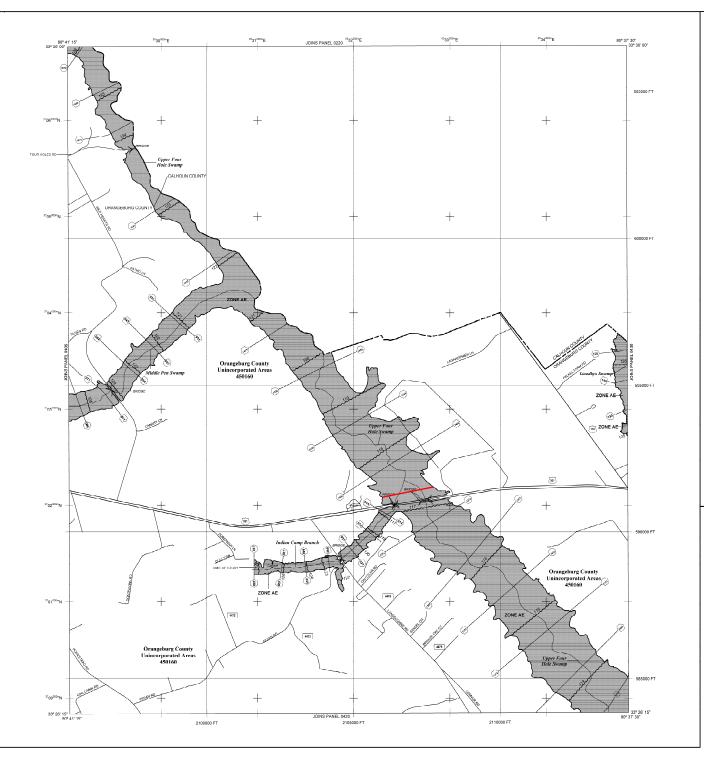






This digital Fixed insurance Ratic Map (FRMI) was produced through a unique cooperative partnership between the State of South Ceromia and the Federal Interruption, Management Agency (FRMI). The State of South Ceromia and the Federal Interruption, Management Agency (FRMI). The State of South Ceromia costs associated with flooring. This is ommortistated by the State's contribution to map floodplain areas of the local local. As a part of this direct, the Datat of Sortin Cerolina has primed in a Cooperating Technical State appreciated with FEMA to procious and marinal this digital Exp.

http://www.dnr.state.sc.us/



LEGEND

SPECIAL FLOOD HAZARD AREAS (SFHAs) SUBJECT TO INUNDATION BY THE 1% ANNUAL CHANCE FLOOD The 1% armsi chance food (100-year food), also known as the base food, is the food that has a 1% chance of being equaled or exceeded in any given year. The Special Food Island Area is the area subject to fooding by the 1% annual chance food. According to the control of the co

No Base Flood Blevations determined.
Base Flood Bevations determined.
Flood depths of 1 to 3 feet (usually areas of ponding); Base Flood
Desirition determined. Flood depths of 1 to 3 feet (usually sheet flow on sloping terrain); average depths determined. For areas of alluvial fan flooding, velocities also determined.

Special Flood Hazard Area formerly protected from the 1% annual chance Rood by a flood control system that was subsequently decettified. Zone AR indicates that the former flood control system is being restored to provide protection from the 1% annual chance or greater flood.

Area to be protected from 1% annual chance flood by a Federal flood protection system under construction: no Base Flood Bevations

Coastal flood zone with velocity nazard (wave action); base Hood Elevations

///

The floodway is the channel of a stream plus any adjacent floodplain areas that must be kept free of encreachment so that the 1% annual chance flood can be carried without substantial increases in flood neutrins.

OTHER FLOOD AREAG Areas of 0.2% annual chance flood; areas of 1% annual chance flood with average deptirs or less than 1 floot or with dramage areas less than 1 square mile; and areas protected by levees from 1% annual chance flood.

ZONE X Areas determined to be outside the 0.2% annual chance floodplain ZONE D Areas in which flood baserds are undetermined, but possible.

COASTAL BARRIER RESOURCES SYSTEM (CBRS) AREAS

OTHERWISE PROTECTED AREAS (OPAs)

Floodplain boundary Floodway boundary Zone D Boundary CBRS and OPA Boundary

(EL 957)

Boundary dividing Special Flood Hazard Area Zones ar — boundary dividing Special Flood Hazard Areas of differ Flood Elevations, flood depths or flood velocities. Flood Elevations, Flood depths or flood velocities.
Base Flood Bevation ine and value; elevation in feet\*
Base Flood Bevation value where uniform within zone;
Alevation in feet\*
American Vertical Colum of 1988. ~~ A12 ~~

Cross section line 23 ---- - 23

----Culted Bone People's or Accepted

Geographic coordinates referenced to the North American Datum of 1963 (NAD 63), Western Hemisphere 97\* 07: 301 32\* 22: 301 1000-meter Universal Transverse Mercator unid values, zone 17

1000-intered unineed in Irralevelse Percelator grant values, 2016 17, \$000-foot grid black South Control State Plane coordinate system, PIPSZONE 3900, Lambert Conformal Conic Projection Bench mark (see explanation in Notes to Users section of this Paper, paner) DX5510 X • MLS MAP REPOSITORIES Refer to Map Repositories list on Map Index.

EFFECTIVE DATE OF COUNTYWIDE FLOOD INSURANCE RATE MAP JANAUARY 16, 2014

EFFECTIVE DATE(S) OF REVISION(S) TO THIS PANEL

For community map revision history prior to countywide mapping, refer to the Communit Map History table located in the Flood Insurance Study report for this jurisdiction

To determine if flood insurance is available in this community, contact your insurance agent or call the National Flood Insurance Program at 1:800-638-6620.

74

NATHEON PARTITION



METERS



(SEE MAP INDEX FOR FIRM PANEL LAYOUT)

COMMUNITY



MAP NUMBER

JANUARY 16, 2014

Federal Emergency Management Agency

COUNTY	Orangeburg			DATE: <u>01/16/2014</u>
ROAD #:	US 301	-	STREAM CROSSING:	Four Hole Swamp
Purpose 8	,	of structurally	/ deficient and functionall in Orangeburg County, S	y obsolete bridge over Four South Carolina.
	A Acknowledge		llated FEMA Floodway?	Yes ✓ No
Pa	nel Number:	45075C0410	C Effective Date:	01/16/2014 (See Attached)
	Passes unde Is in contact v	file Sheet Nur r the existing l with the existir	nber illustrated low chord elevation. ng low chord elevation. e finished grade elevatio	s the existing 100 year flood: n.
	"No-Rise" rec	ssessment including the street of the string series of the strings	dicates this project may b	
			dicates this project may roby a detailed hydraulic a	equire a CLOMR/LOMR. malysis.
	Justification:			

IV.	Pr	elim	inary Bridge Ass	essment						
	A.		cate Existing Pla Bridge Plans	ns ✓ Yes No	File No.	38.340	_Sheet No. <u>6-10</u>	_(See Attached)		
		b.	Road Plans	✓ Yes No	File No.	38.618	_Sheet No. <u>38-39</u>	O_(See Attached)		
	B.		torical Highwate USGS Gage	r Data ☐ Yes ✓ No	Gage No.		Results:			
		b.	SCDOT/USGS				ns .08 (123.09 NAVI	O 88)		
		C.	Existing Plans	√ Yes No	See Abov	е				
V.	Fie	eld F	Review							
	A.		sting Bridge ngth <u>:        245.</u> 8	8 ft. Width:	31.3	ft. Max	k. span Length:	22.33 ft.		
		Aliç	gnment: 🔽 Ta	angent	Curved					
		Brid	dge Skewed:	Yes ✓	No Ar	gle:	*			
		End	d Abutment Type	: <u>Vertical C</u>	oncrete					
		Rip	orap on End Fills:	✓Yes	No	Condition	: Okay(On RT U/S	8)		
	Superstructure Type: Flat Slab Substructure Type: Piles									
		Util	ities Present:	✓ Yes Describe:			J/S; Water, Gas, n D/S of BR			
		Del	bris Accumulatio	n on Bridge			Horizontally: Vertically:	0 % 0 %		
		Hyd	Iraulic Problems:		No Controlled	by D/S BF	₹			

Field	d Review (cont.)									
	Hydraulic Features a. Scour Present: ✓ Yes  No Location: <u>Low Flow Channels</u>									
(	Distance from F.G. to Normal Water Elevation: Distance from Low Steel to Normal Water Elev.: Distance from F.G. to High Water Elevation: Distance from Low Steel to High Water Elev.:  Distance from Low Steel to High Water Elev.:  2.0 ft.									
f	. Channel Banks Stable: ✓ Yes									
ç	g. Soil Type: Mouzon Fine Sandy Loam									
ł	n. Exposed Rock: Yes No Location:									
i	Give Description and Location of any structures or other property that could be damaged due to additional backwater.  None									
C. I	Existing Roadway Geometry									
á	<ul> <li>a. Can the existing roadway be closed for an On-Alignment Bridge Replacement</li></ul>									
	Bridge on 4 Lane Section of 301 and D/S BR can be used during construction for traffic in both directions.									
	If "yes", does the existing vertical and horizontal curves meet the proposed design speed criteria?									
	Yes									
	If "No", will the proposed bridge be:  Staged Constructed Replaced on New Alignment									

VI.	Field I	Revi	iew	(con	t.)																		
A.	Propo	sed	Brio	dge	Red	om	me	nda	tio	า:													
	Len	gth:		2	94 f	t.	,	Wid	th:			44	ft.		Ele	vati	on:		122.	<u>30</u> f	t.		
	Span	Ara	ange	emei	nt: <u>4</u>	14'-4	44'-	44'-	44	-44	'-44	'-30	)'										
	No	tes:	Loc spa	atior ns a	n of re li	pie imit	rs a	are o	criti low	cal ⁄nsti	for rear	Hyd n U	Irau S 3	lic I 01	Effici NB E	enc Brid	y. ge.	New	/ Bric	lge	leng	th an	<u>d</u>
		RI		GE (	SITI	= D	IAG	ERΔ	N/I·	/Sh	OW/	No	rth i	Δrrc	w ar	nd [	)iro	ction	n of F	Elova	Λ)		
		Ы	יטוא		3111	_	AG	אאופ	IVI.	(OII	OW	INOI	1117	AITC	ow ai	iu L	שווכ	Clioi	1011	TOW			
																					$\perp$		$\uparrow$
				+	+		-														+		
																							N
US 301 S Orangebi					+		$\dashv$				$\mathbb{H}$								-	$\dashv$	+		
Orangeo	urg _ I I				+	1					₩			₩						$\dashv$			
$\leftarrow$				-	-	$\vdash$	+	-		rond		4 D						+					
				$\dashv$			-		_ ٢	ropo	sec	1 B											
				No.																			
					+	-	-											-		_	_		
				Mountain														$\vdash$				+	>
								T												1			LIC 204 ND
								$\mathbb{H}$	E	xisti	ng I	3R								_			US 301 NB to Santee
					+	-	H	-				4	ᆚ			-		$\sqcup$	+	-			
							1																
						1														$\perp \downarrow$			
			+			-	-											+		$\dashv$			
							1	1				+						+		+			
							-					+								-			
			+			-	+	-										-			1		
	L																	_			11		

Performed By: T. P. Knight

### South Carolina Department of Transportation Location and Hydraulic Design of Encroachments on Floodplains Checklist

23 CFR 650, this regulation shall apply to all encroachments and to all actions which affect base floodplains, except for repairs made with emergency funds. Note: These studies shall be summarized in the environmental review documents prepared pursuant to 23 CFR 771.

l.	PROJECT DESCRIPTION
A.	Narrative Describing Purpose and Need for Project  a. Relevant Project History: b. General Project Description and Nature of Work (attach Location and Project Map): c. Major Issues and Concerns:
В.	Are there any floodplain(s) regulated by FEMA located in the project area?  Yes  No
C.	Will the placing of fill occur within a 100-year floodplain?  Yes No
D.	Will the existing profile grade be raised within the floodplain?
E.	If applicable, please discuss the practicability of alternatives to any longitudinal encroachments.
F.	Please include a discussion of the following: commensurate with the significance of the risk or environmental impact for all alternatives containing encroachments and those actions which would support base floodplain development:

SCDO'	 Γ Hydra	aulic Engineer	Date
H.	determi manage	ine if the proposed highway action	sources and floodplain management agencies consulted to ion is consistent with existing watershed and floodplain current information on development and proposed actions i locumentation.
G.		discuss the practicability of alter patible floodplain development.	rnatives to any significant encroachments or any support o
	d.	Were any measures used to revalues impacted by the action	restore and preserve the natural and beneficial floodplain ?
	C.	What measures were used to	minimize floodplain impacts associated with the action?
	b.	What are the impacts on the n	natural and beneficial floodplain values?
	a.	What are the risks associated	with implementation of the action?